ECOLOGICALLY OR BIOLOGICALLY SIGNIFICANT MARINE AREAS (EBSAs) IN SOUTH AFRICA

Recap: EBSA identification and updates

Information Session 22 October 2020, MS-TEAMS








On behalf of:









What are EBSAs and what are they meant for?

- EBSAs describe delineated features or areas of the ocean or coasts that have high ecological or biological importance and which may require enhanced management or conservation measures
- Must meet with (score highly in terms of) ≥ one of seven special criteria that were prescribed by the CBD
- "The description of marine areas meeting the criteria for EBSAs does not ... have economic or legal implications, and is strictly a scientific and technical exercise"
- The CBD encourages parties to use EBSAs as a tool to progress towards implementation of ecosystem-based management

- **Uniqueness or rarity**
- Vulnerability, fragility, sensitivity or slow recovery
- Special importance for the life history stages of species
- Special importance for threatened, endangered or declining species or habitats
- **Biological productivity**
- **Biological diversity**
- **Naturalness**

- Enhanced management or conservation measures for EBSAs may be achieved through a variety of approaches, including through formal protection, MSP zoning, EIAs or other tools
- "The identification of ecologically or biologically significant areas and the selection of conservation and management measures is a matter for States and competent intergovernmental organizations."



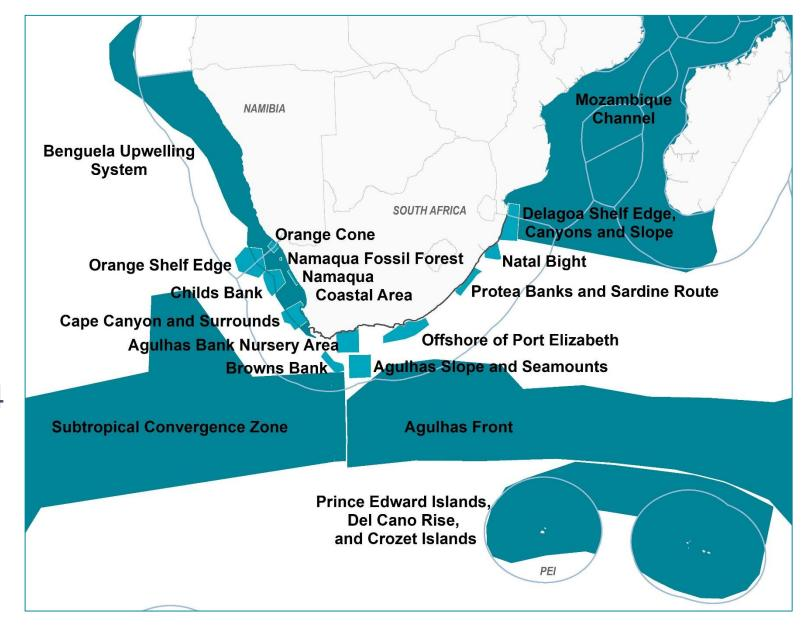






South Africa's EBSAs

- Areas meeting EBSA criteria have been previously identified and described through CBD processes (regional workshops)
- Adopted by CBD-COP in 2014
- 12 EBSAs within EEZ, 7 shared with neighbouring countries or extending into ABNJ



South Africa example:

Namaqua Fossil Forest

- •Small (2 km²) seabed outcrop composed of fossilized yellow-wood trees.
- •136-140 m depth range on the middle shelf off the Namaqualand coast.
- •Composed of laterally extensive slabs of rock of lengths greater than 5 m and usually less than 1 m in width.
- •Colonized by fragile, habitat-forming scleractinian corals.



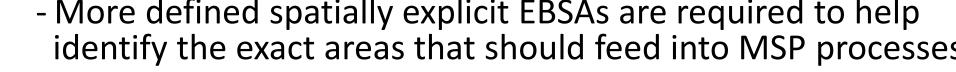
Criterion	Rank	Justification
Uniqueness or rarity	Н	Only known in-situ fossilized yellowwood forest in region; One of the few
		confirmed localities of in-situ cold-water corals.
Vulnerability, fragility, sensitivity,	Н	The fossilized wood and accompanying cold-water coral colonies are
or slow recovery		considered vulnerable to any activities that could impact on the seabed.

MARISMA project (Benguela Current Marine Spatial Management and Governance Project, 2014-2020)

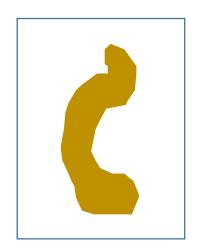
- Regional project involving Benguela Current states, supported by Benguela Current Commission and German government
- Supports national processes to achieve ecosystem-based management (especially MSP)
- For the environment/conservation sector, EBSA descriptions identified as a useful tool to put forward the "environmental ask" to planners
- EBSAs to be used to address MSP goal of identifying ecologically and biologically important areas and integrating biodiversity objectives into decision-making, to achieve ecosystem-based management.

Revising our EBSAs – why?

- We wanted to enhance the usefulness of EBSAs as a tool to inform MSP
- MSP requires detailed descriptions and delineations
 - Original delineations too coarse to be useful for integration into Spatial Management Plans that also need to include other sectors/stakeholders
 - More defined spatially explicit EBSAs are required to help identify the exact areas that should feed into MSP processes



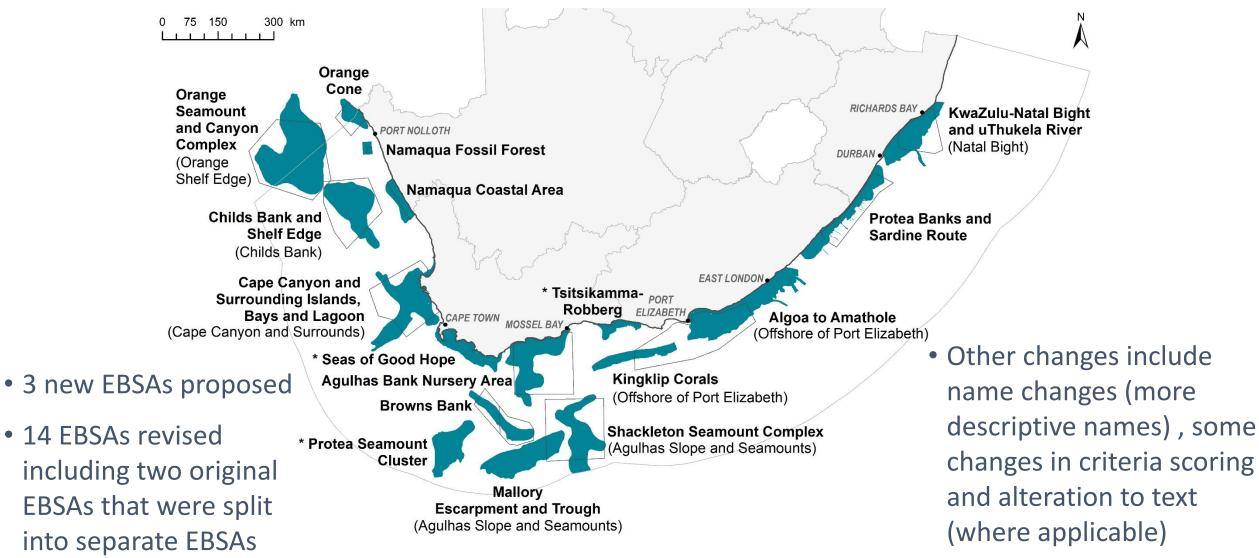
- New scientific information
- Availability of expertise and analytical methods for more systematic evaluation and delineation of EBSAs
- The need for a more robust and cross-sectorally inclusive EBSA process



Revising our EBSAs – how?

- Used updated marine ecosystem map
- Systematic biodiversity planning approach to identify new potential areas to be assessed against EBSA criteria
- National workshops (4) and online interactive EBSA information repository
 https://cmr.mandela.ac.za/EBSA-Portal for wide consultation with stakeholders and experts on required changes and new potential EBSAs
- Sophisticated spatial analytical techniques to delineate or revise boundaries
- Regular engagement on process and progress with DEFF's National Marine Biodiversity SWG
- Regional workshops and review (especially for BCLME transboundary EBSAs)
- International review facilitated by BCC and GIZ

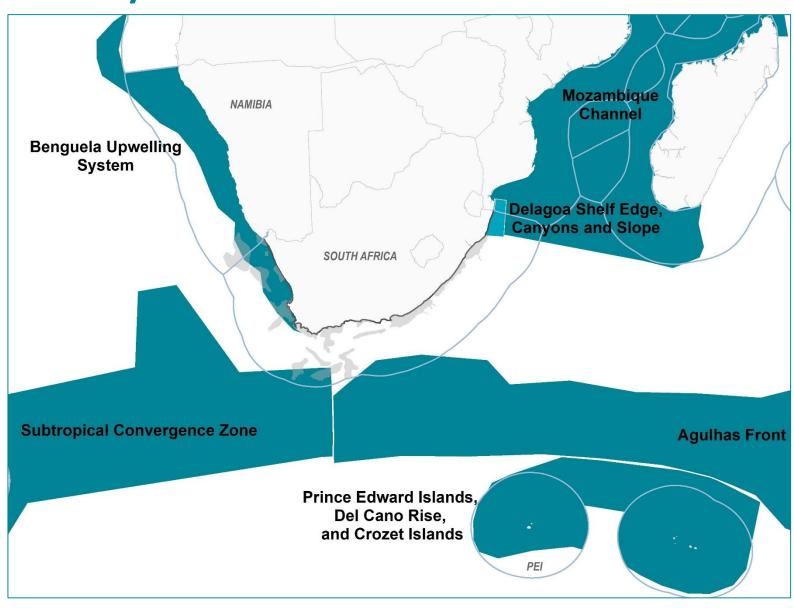
What modifications have been made?



 Changes in boundary delineations (new and improved information; attempt to have greater alignment of EBSA with feature of importance)

What EBSAs haven't changed and why?

- EBSAs extending into ABNJ excluded (premature to preempt decision by CBD on the review processes for these EBSAs beyond national jurisdiction)
- Transboundary EBSAs shared with countries outside of the BCLME (Mozambique, France): beyond scope of project
- These are mainly "Type 3" or "Type 4" EBSAs (e.g. not spatially fixed) - of less relevance for informing MSP



- New and revised descriptions approved by Minister
- Submitted to CBD and will be reviewed once they clarify process

Thank you.....

